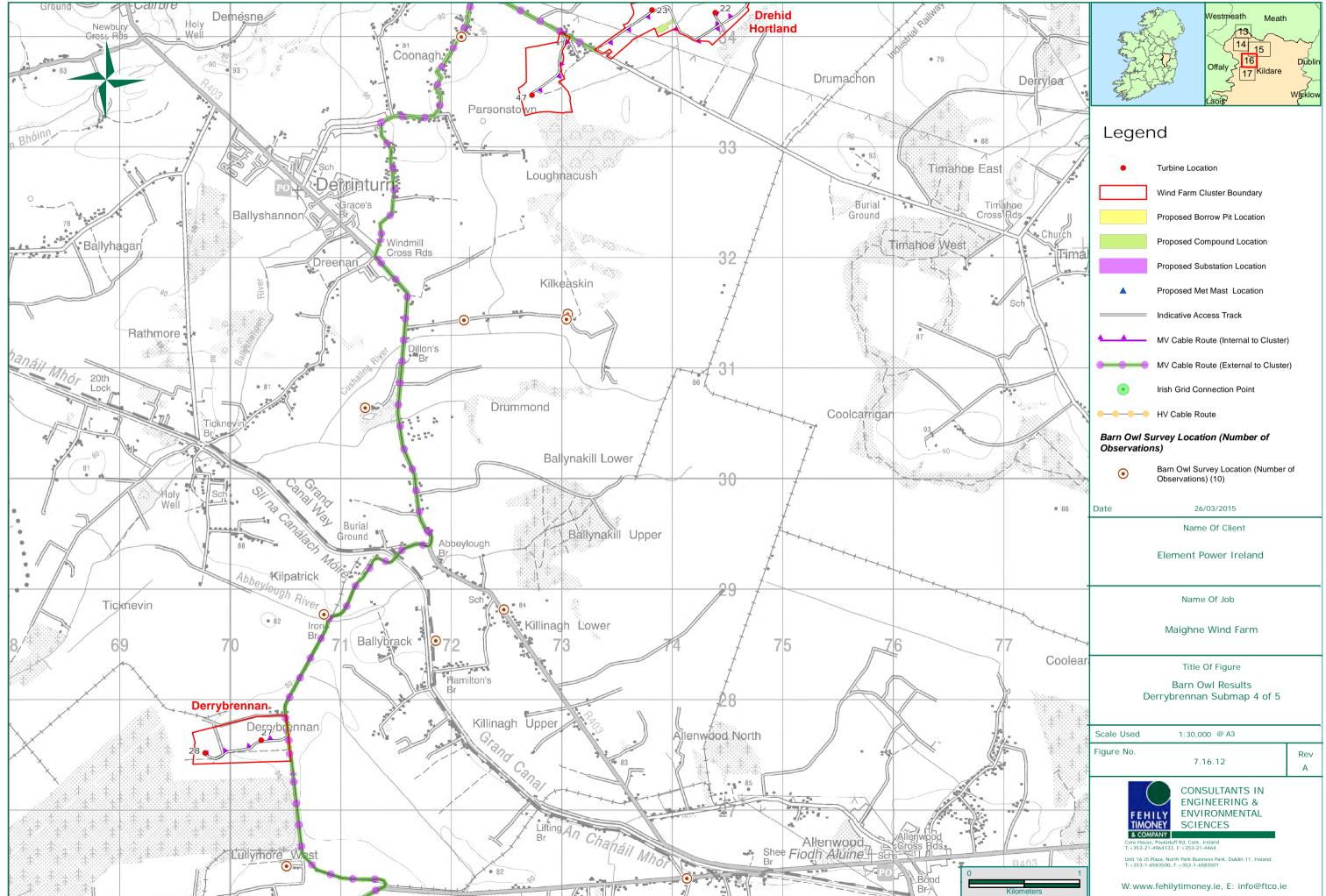
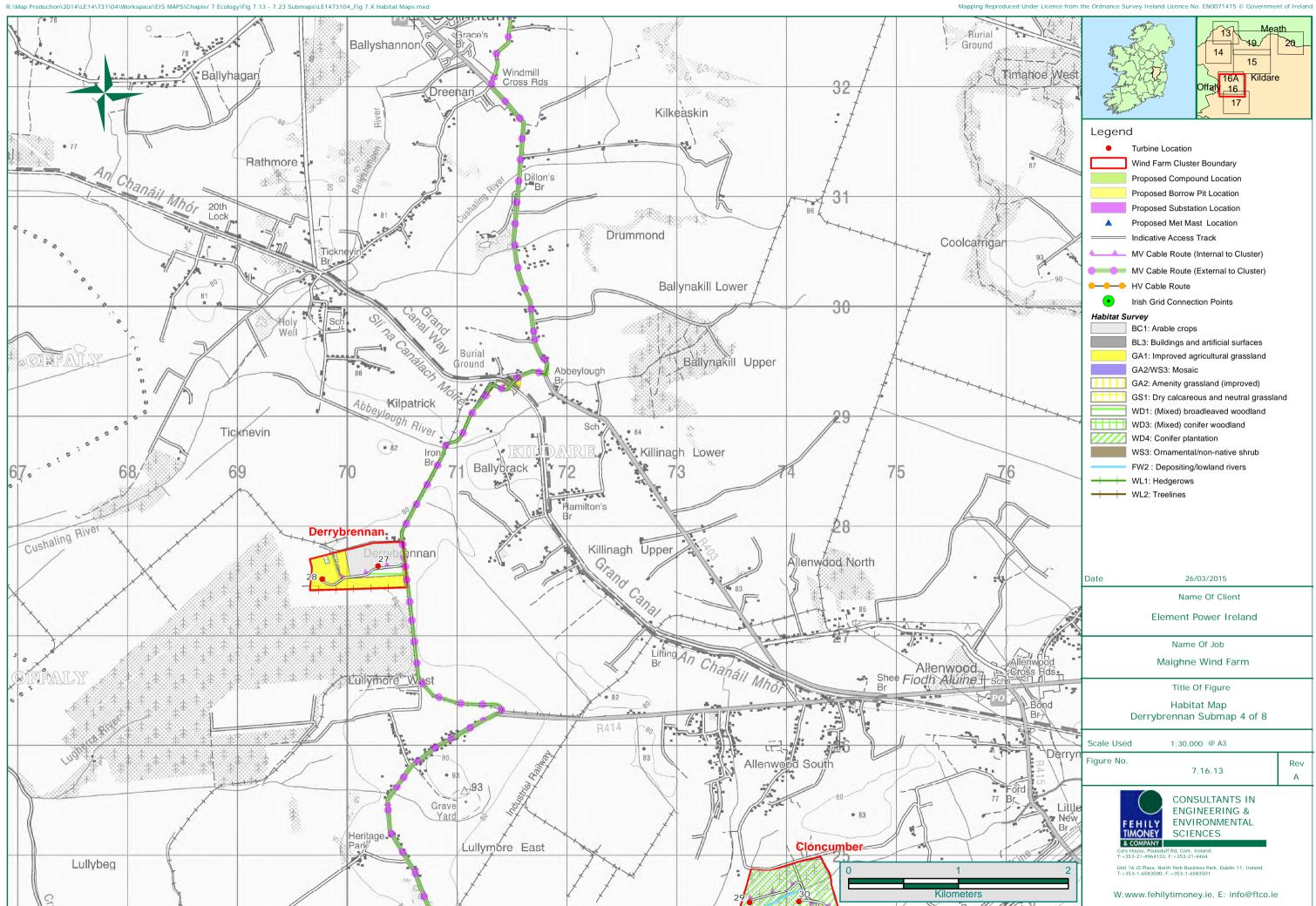
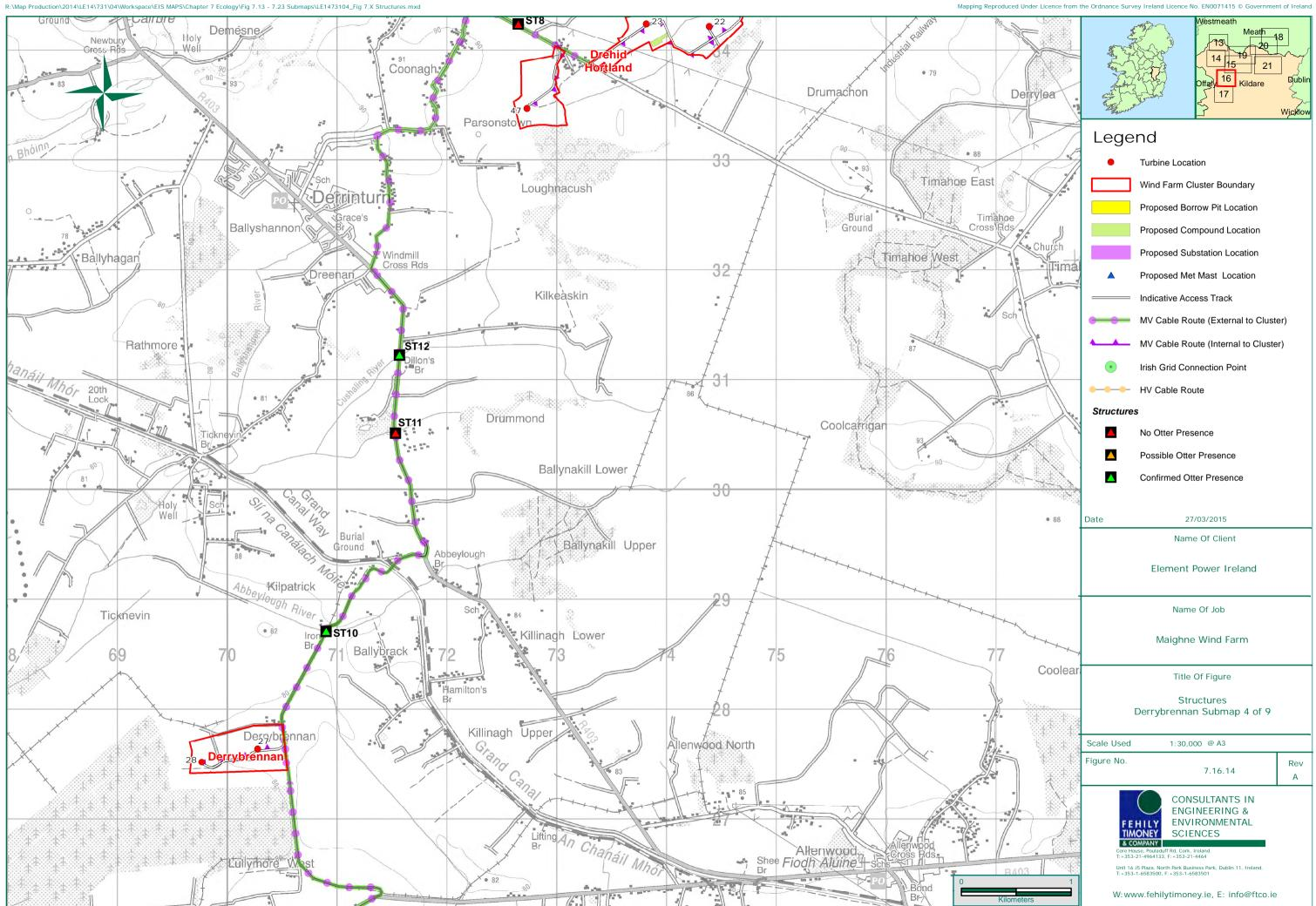
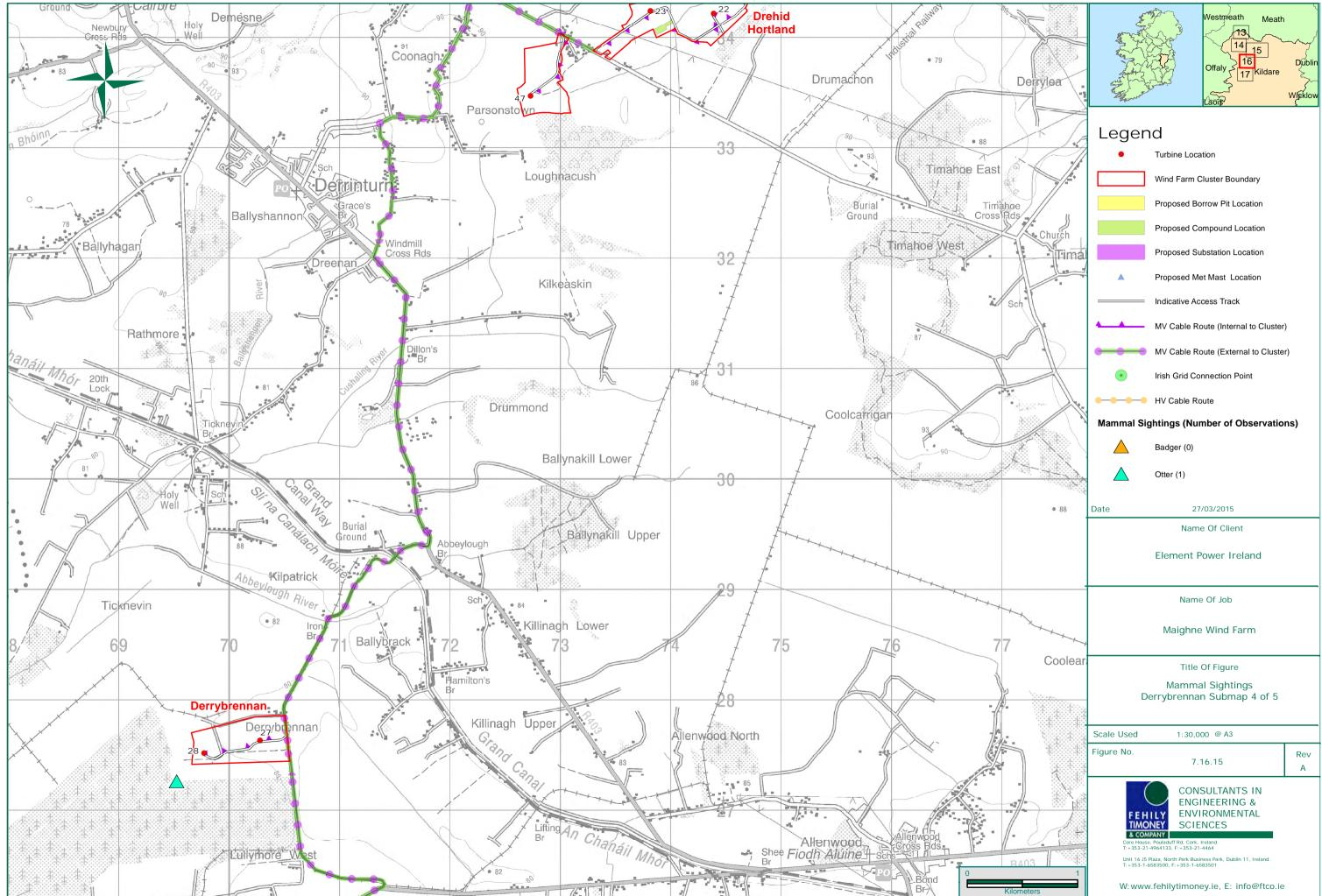


# Mapping Reproduced Under Licence from the Ordnance Survey Ireland Licence No. EN0071415 © Govern

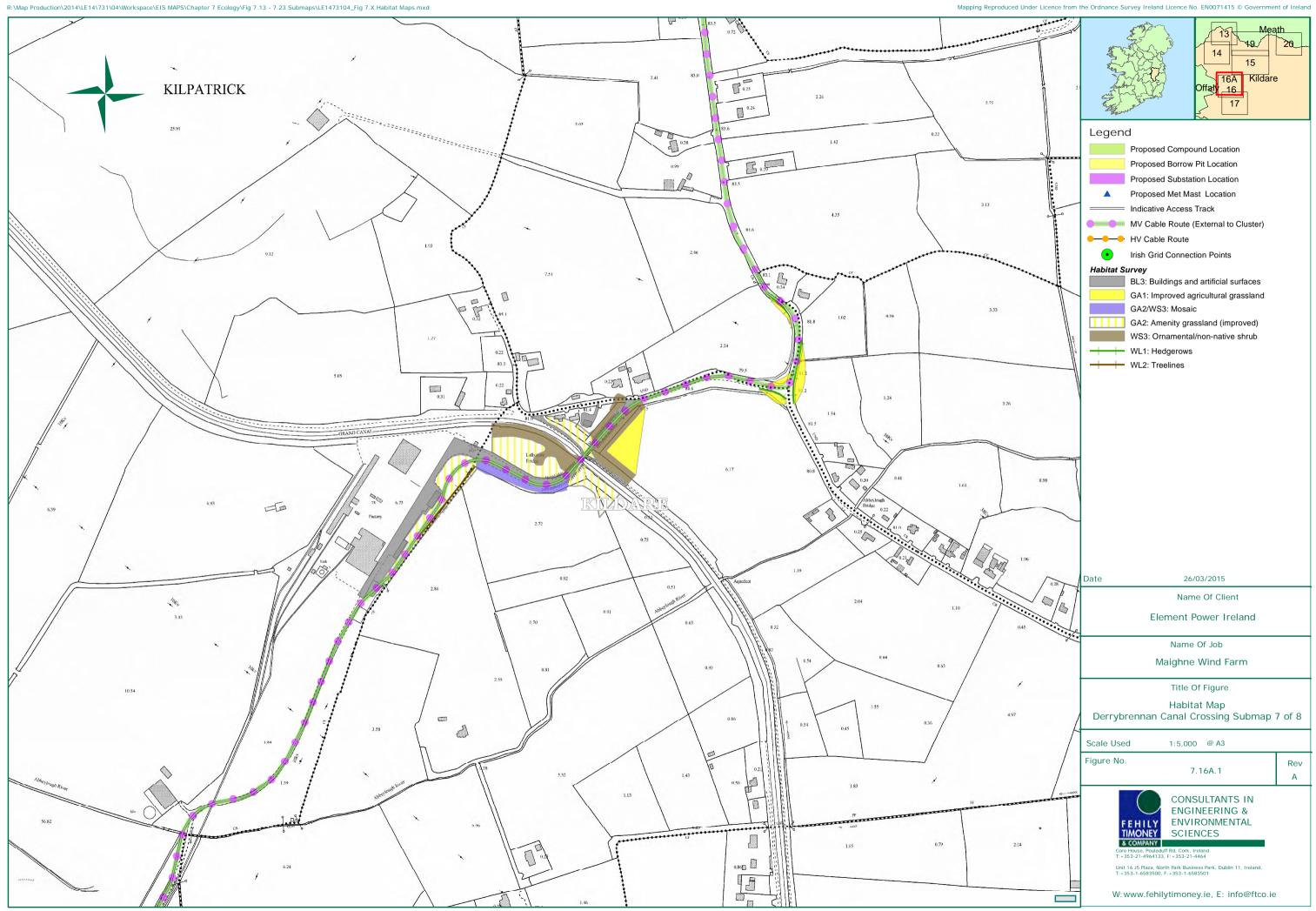


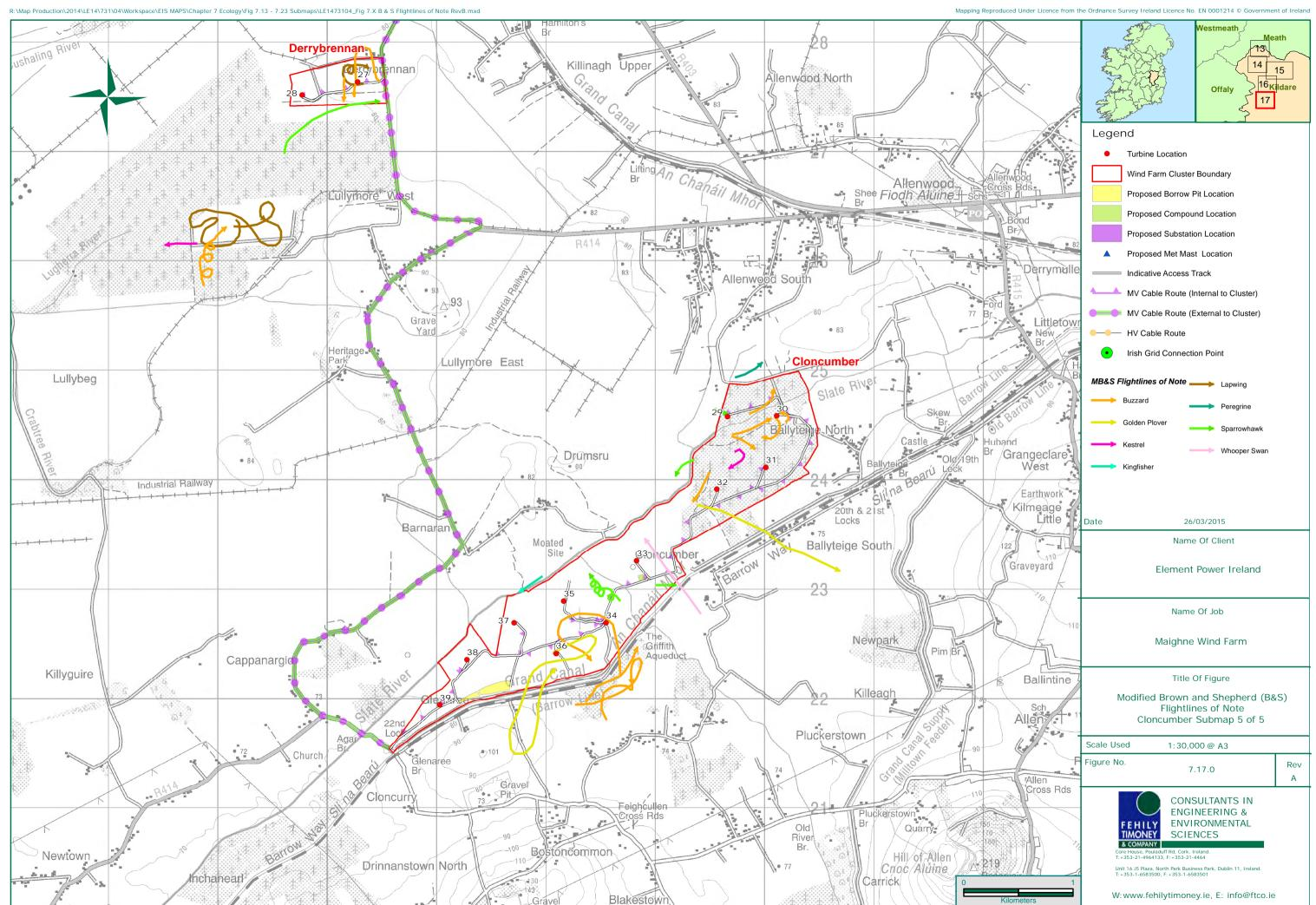


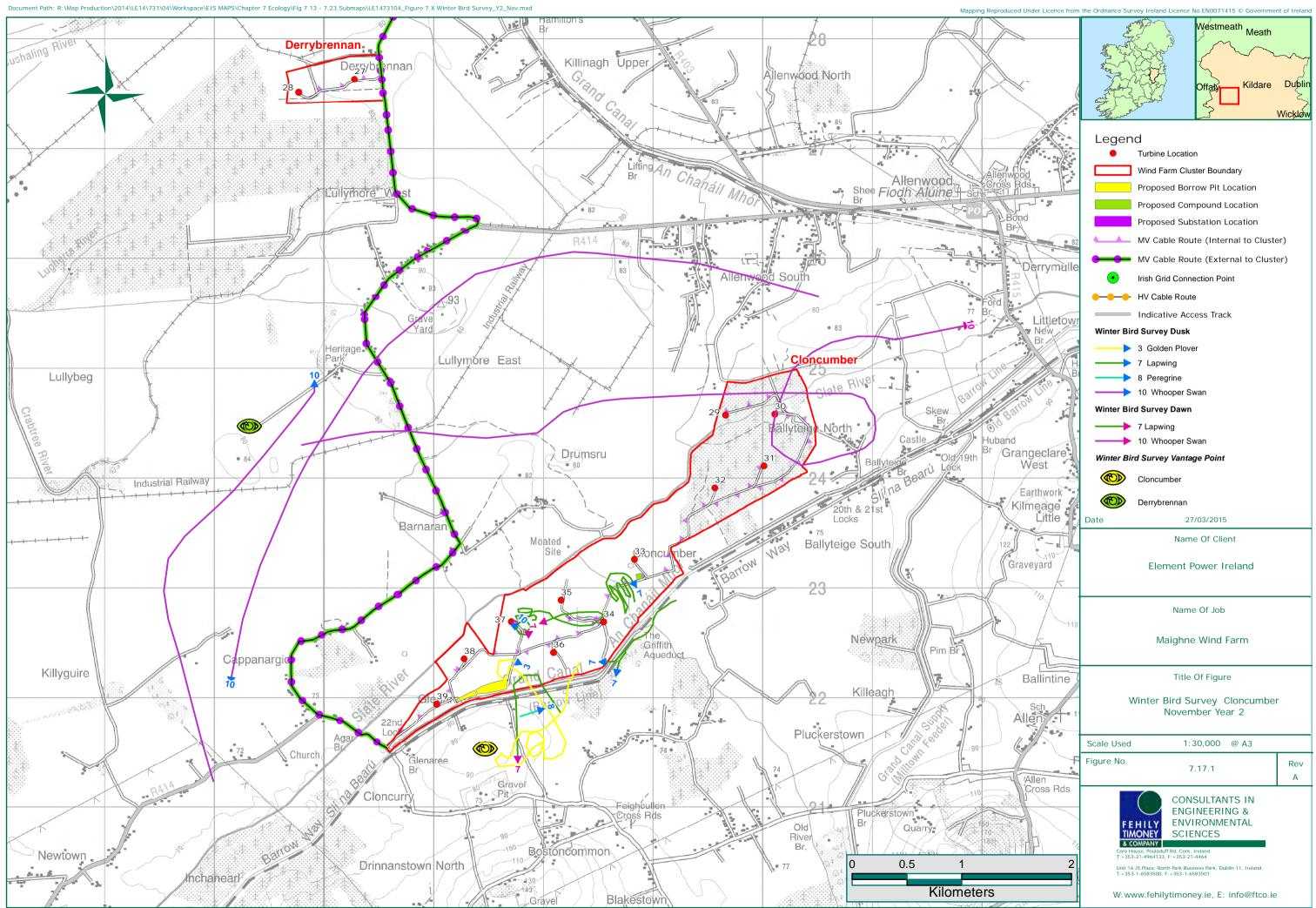


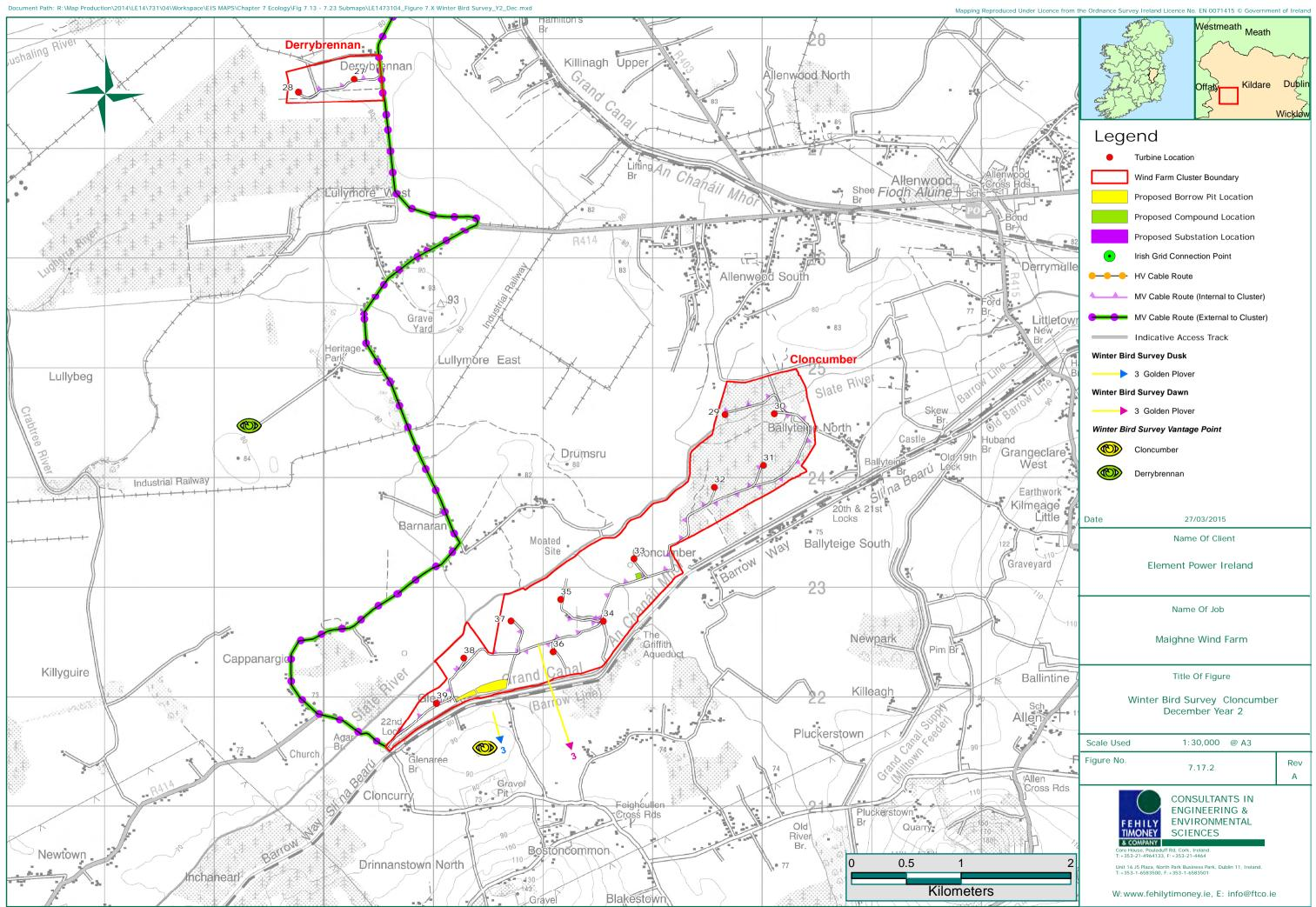


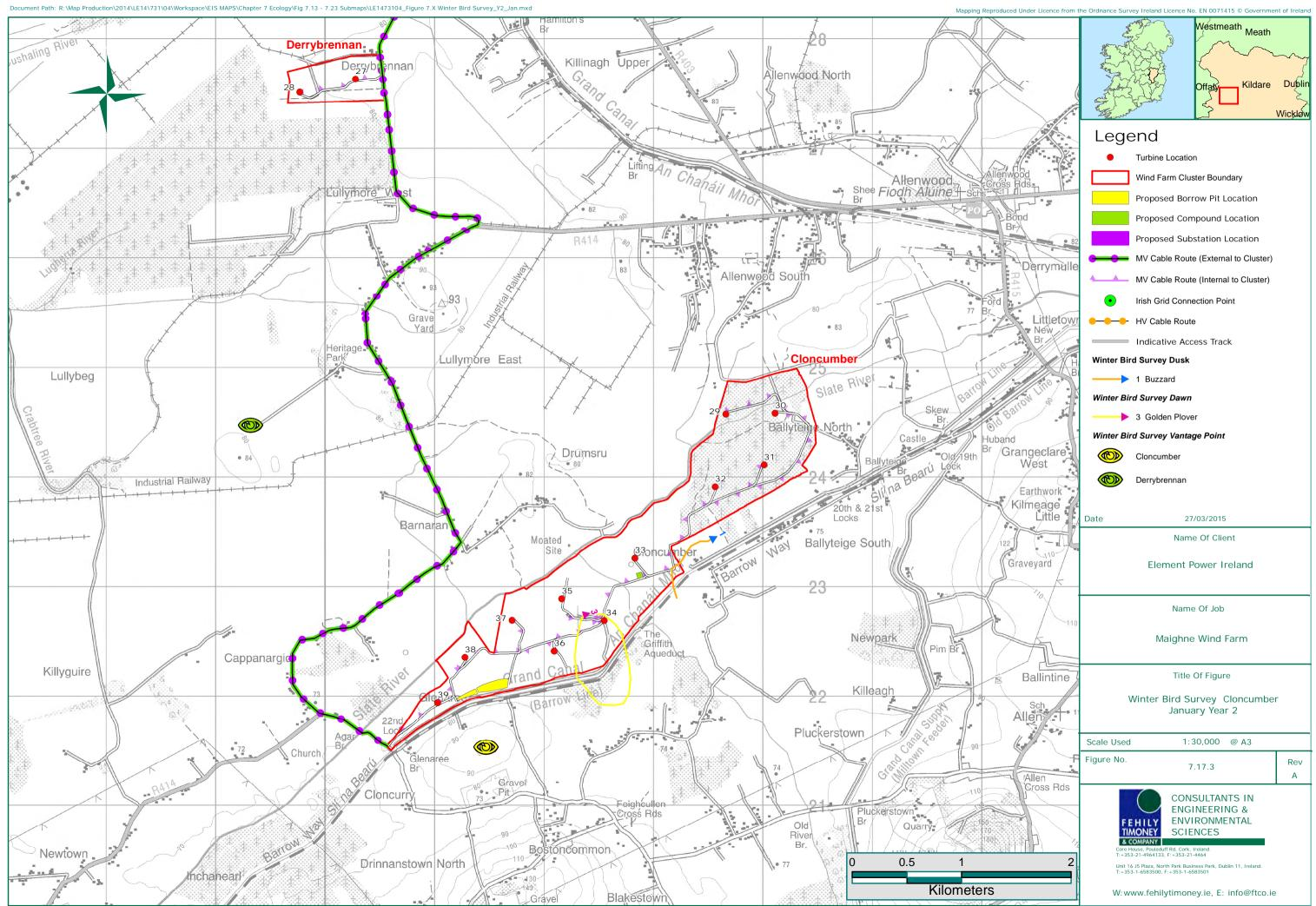


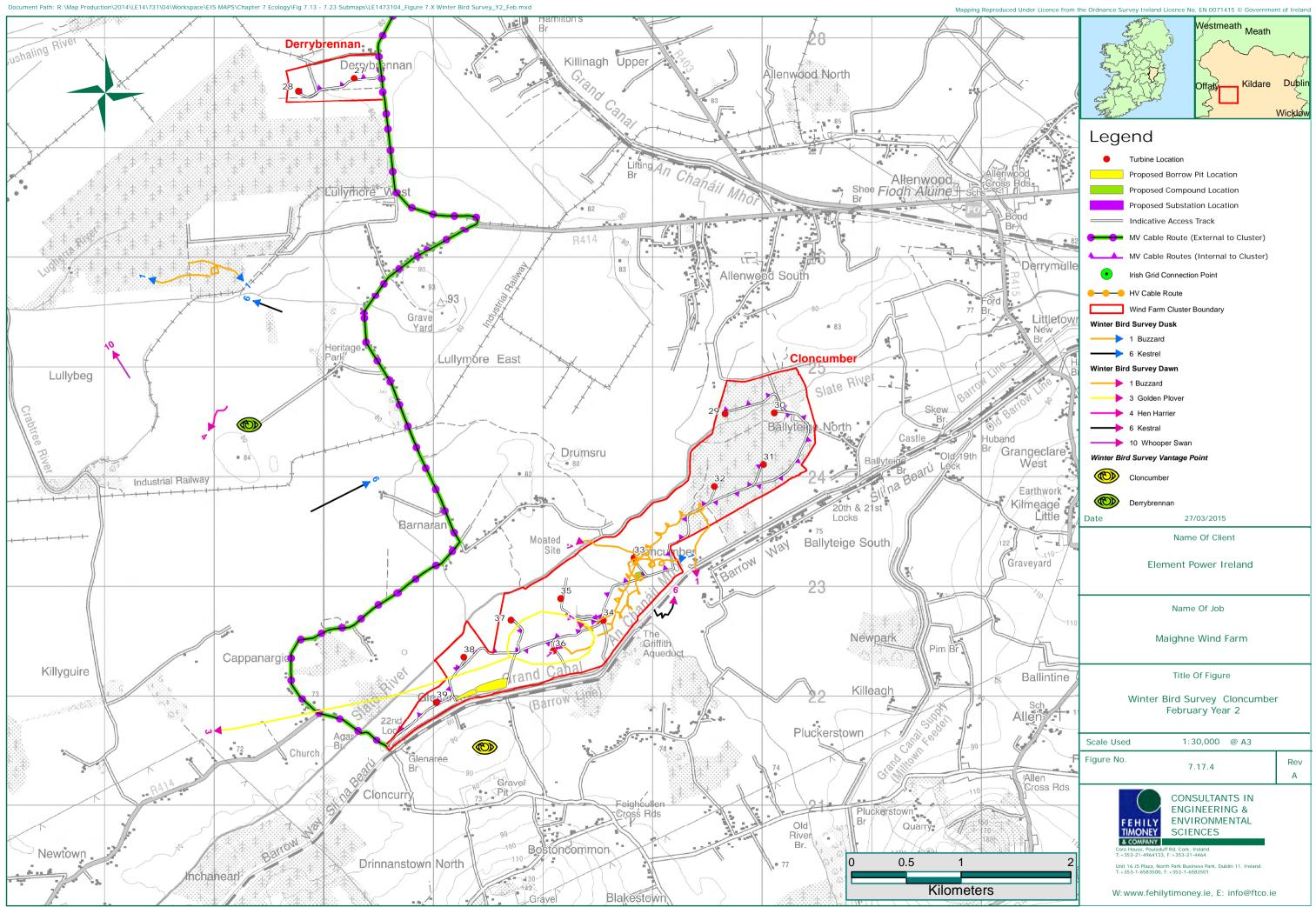




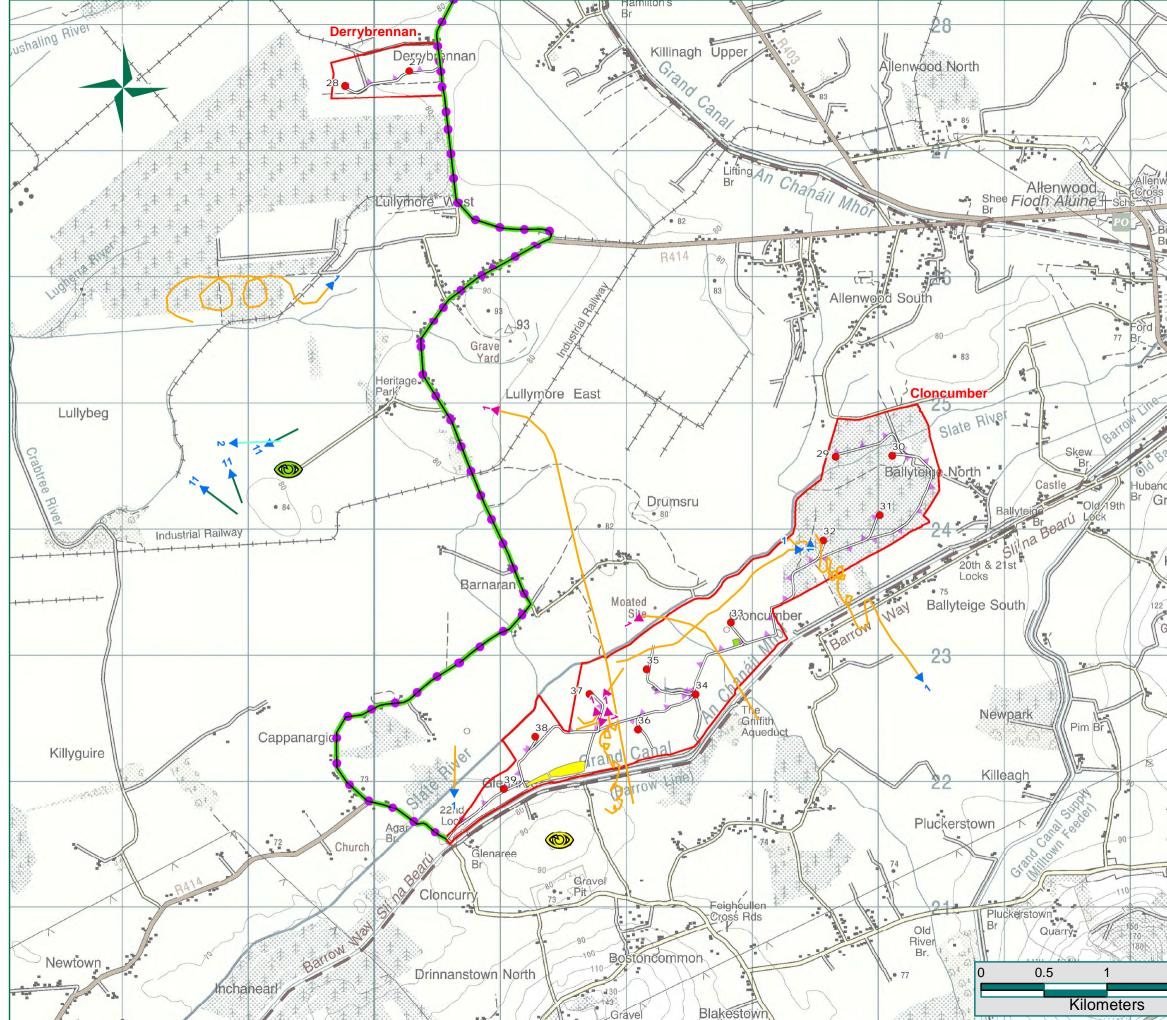




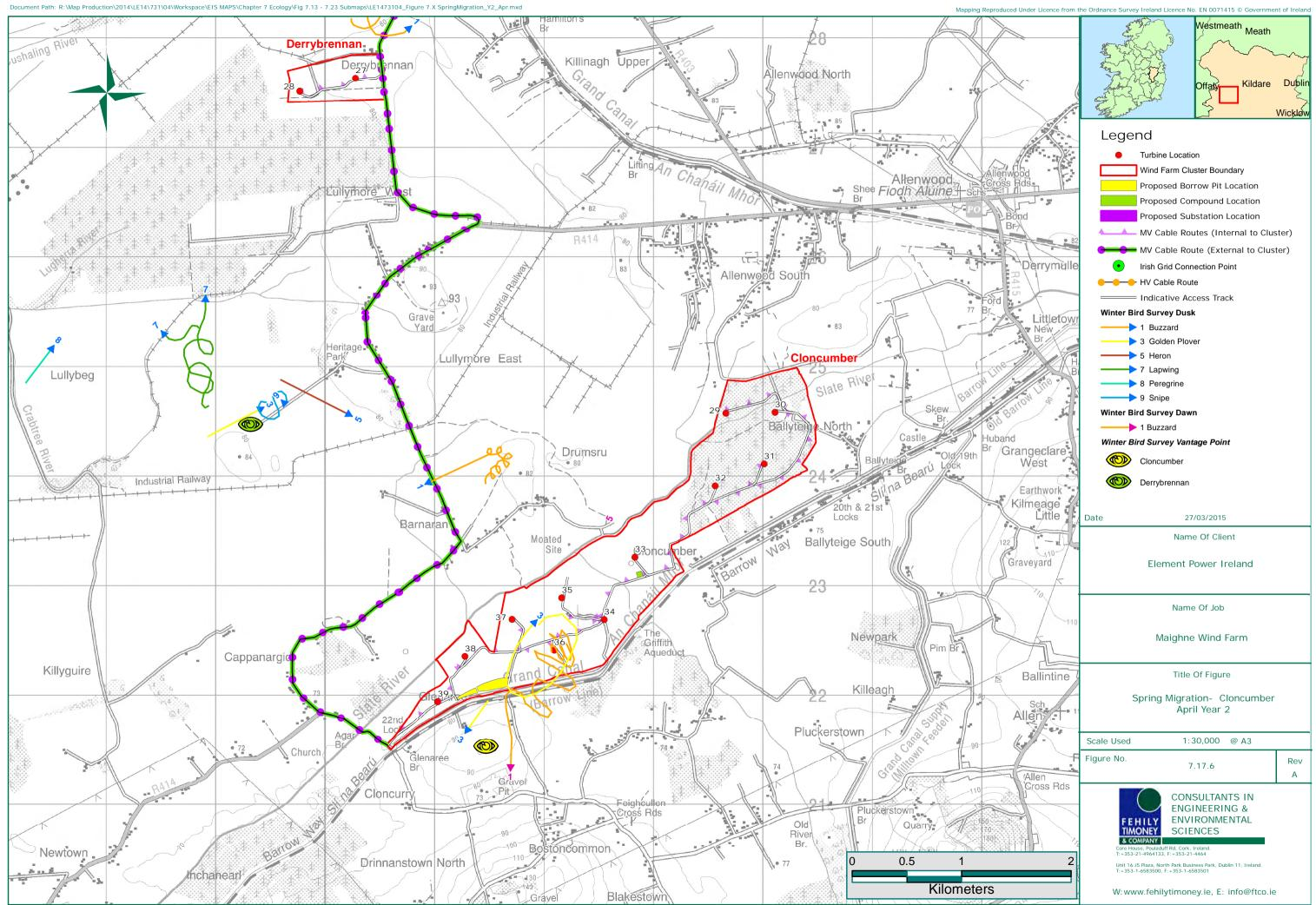


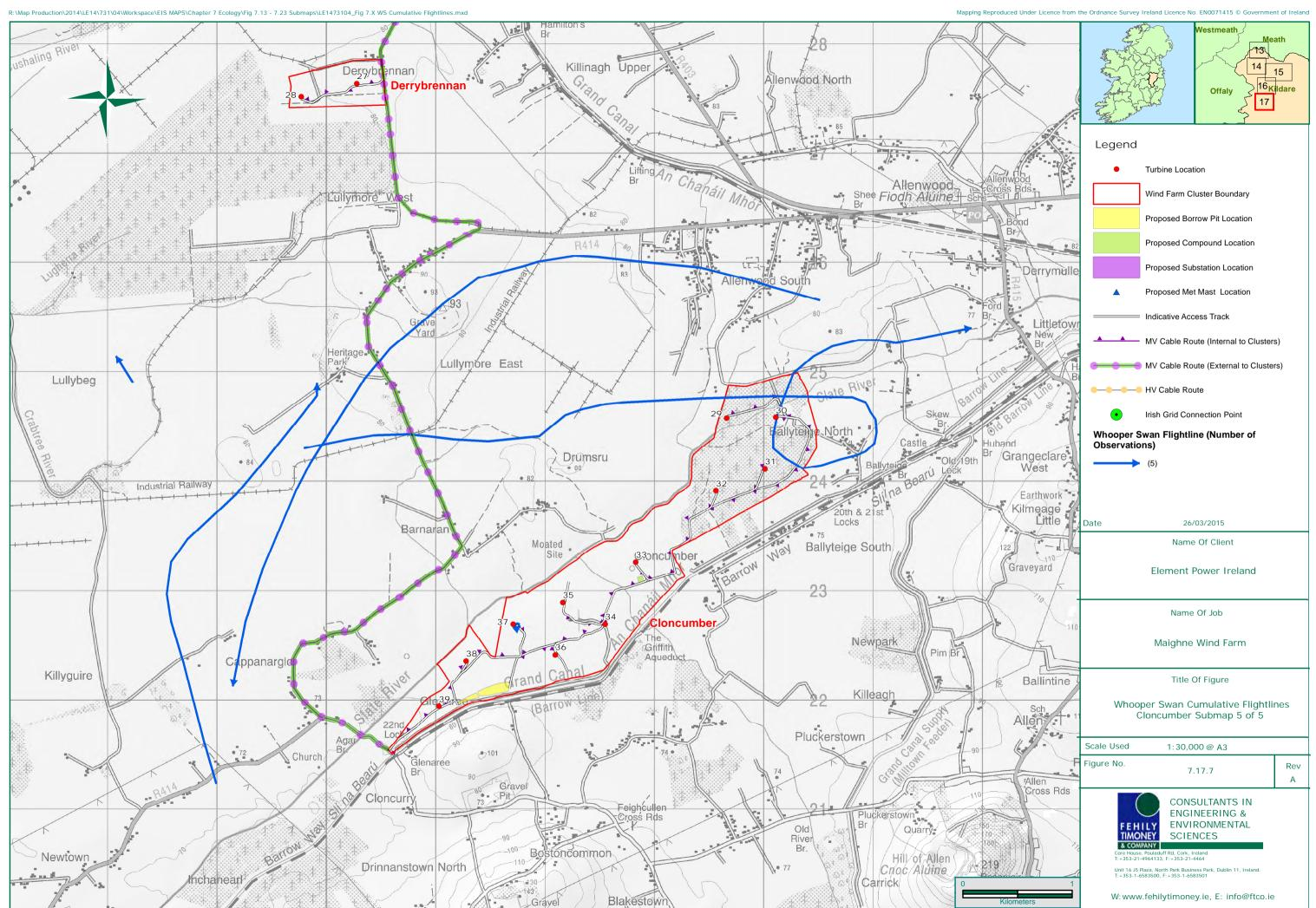


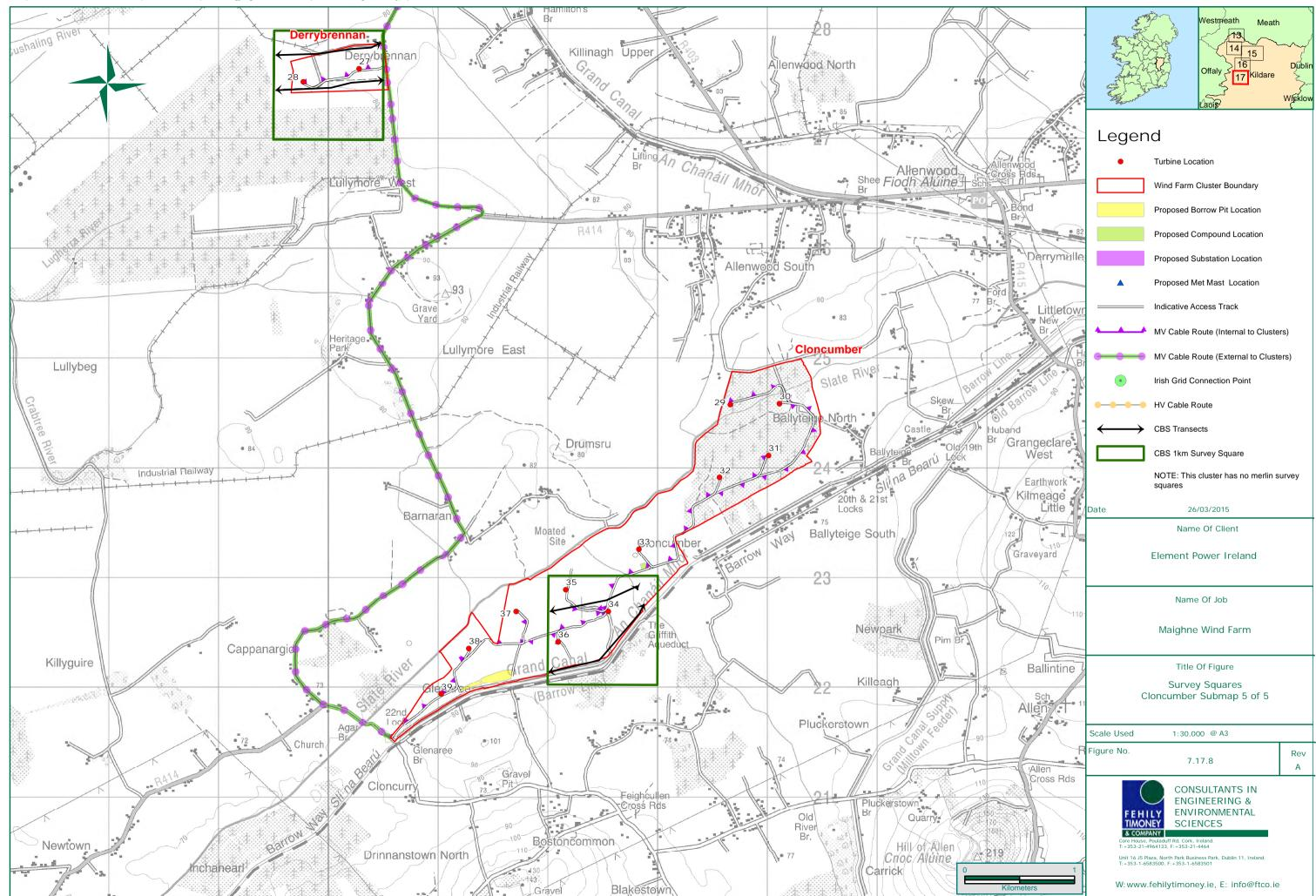




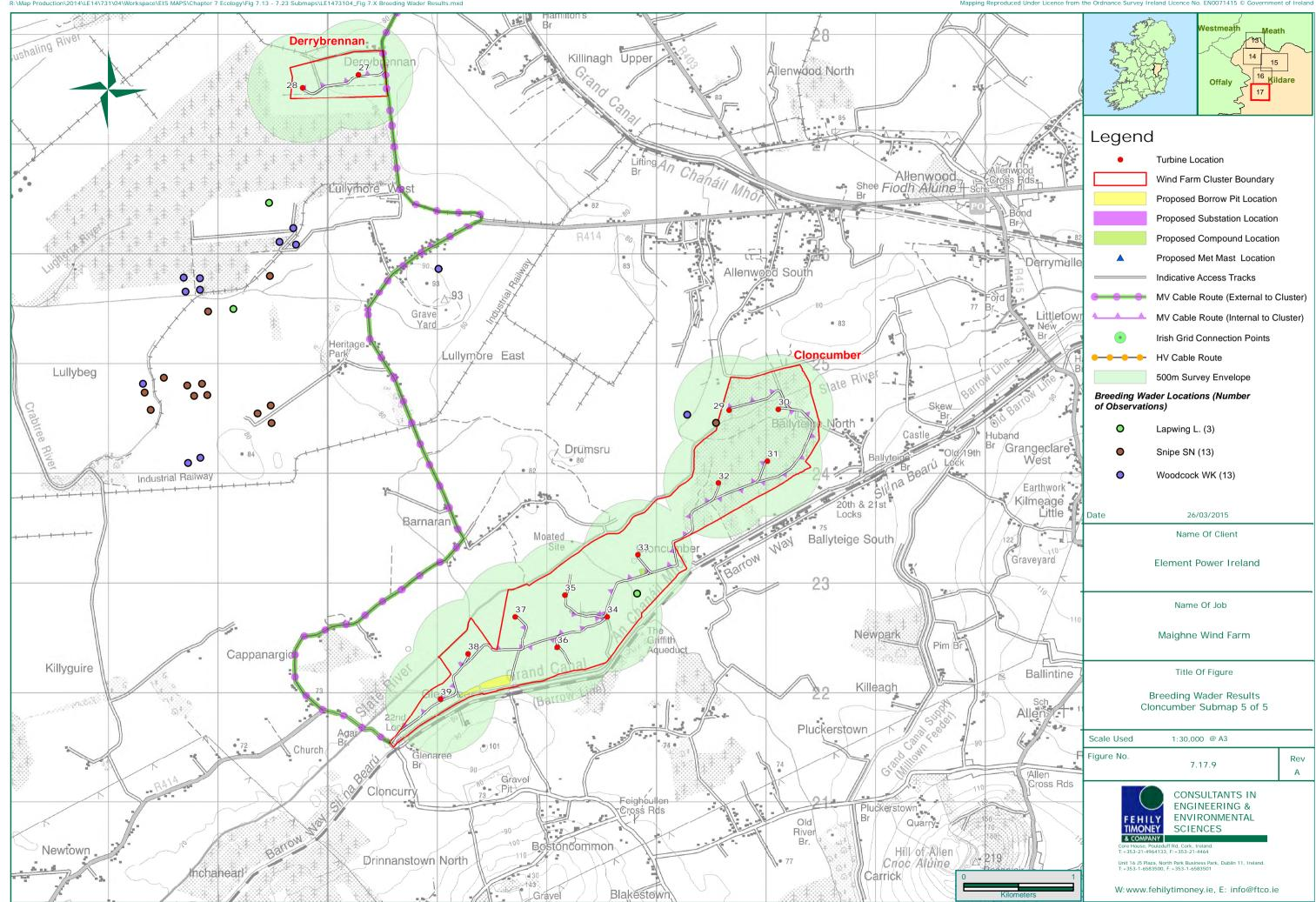
ced Under Licence from t	he Ordnance Survey II	reland Licence No	o. EN 0071415 © Governme	ent of Ireland
	En starter		Westmeath Meath	
			Jan Martin	
	En fr	行	~	5
M.	Att S	Jed .	Offaty Kildare	Dublin
	and the second	- Aller		Wickløw
	Legend			
		rbine Location	1	
AL T	Wind Farm Cluster Boundary			
s Rds	Proposed Borrow Pit Location			
J-J-3	Proposed Compound Location			
Bônd Br-	Proposed Substation Location			
. 82	MV Cable Routes (Internal to Cluster)			
Derrymulle		/ Cable Rout	e (External to Clust	er)
R41	Irish Grid Connection Point			
J	++++++++++++++++++++++++++++++++++++++			
Littletowr				
Br	Indicative Access Track  Winter Bird Survey Dusk			
	1 Buzzard			
B	2 Fieldfare			
in Line				
arrow Loso	Winter Bird Survey Dawn			
nd .	Winter Bird Survey Dawn			
angeclare	Winter Bird Survey Vantage Point			
West	Cloncumber			
Earthwork				
Kilmeage	$\sim$	rrybrennan	/02/2015	
	Date 27/03/2015			
	Name Of Client			
Graveyard /	Element Power Ireland			
The K				
X		Name	e Of Job	
110				
× Am		Maighne	e Wind Farm	
Ballintine	Title Of Figure			
Sch	Winter Bird Survey Cloncumber March Year 2			
Allen T 1		iviaro	ni tedi Z	
6	Scale Used	1:3	30,000 @ A3	
F	Figure No.	7	.17.5	Rev
Allen Cross Rds		/	7. J	А
Cross Rds			SULTANTS IN	
	EEH	The second se	NEERING & RONMENTAL	
A S	TIMO		NCES	
	& COMPANY Core House, Ouladuff Rd, Cork, Ireland. T: +353-21-4964133, F: +353-21-4464			
2	Unit 16 J5 Plaza, North Park Business Park, Dublin 11, Ireland. T:+353-1-6583500, F:+353-1-6583501			
	W: www	fehilytimone	ey.ie, E: info@ftco.i	е
AM	L			





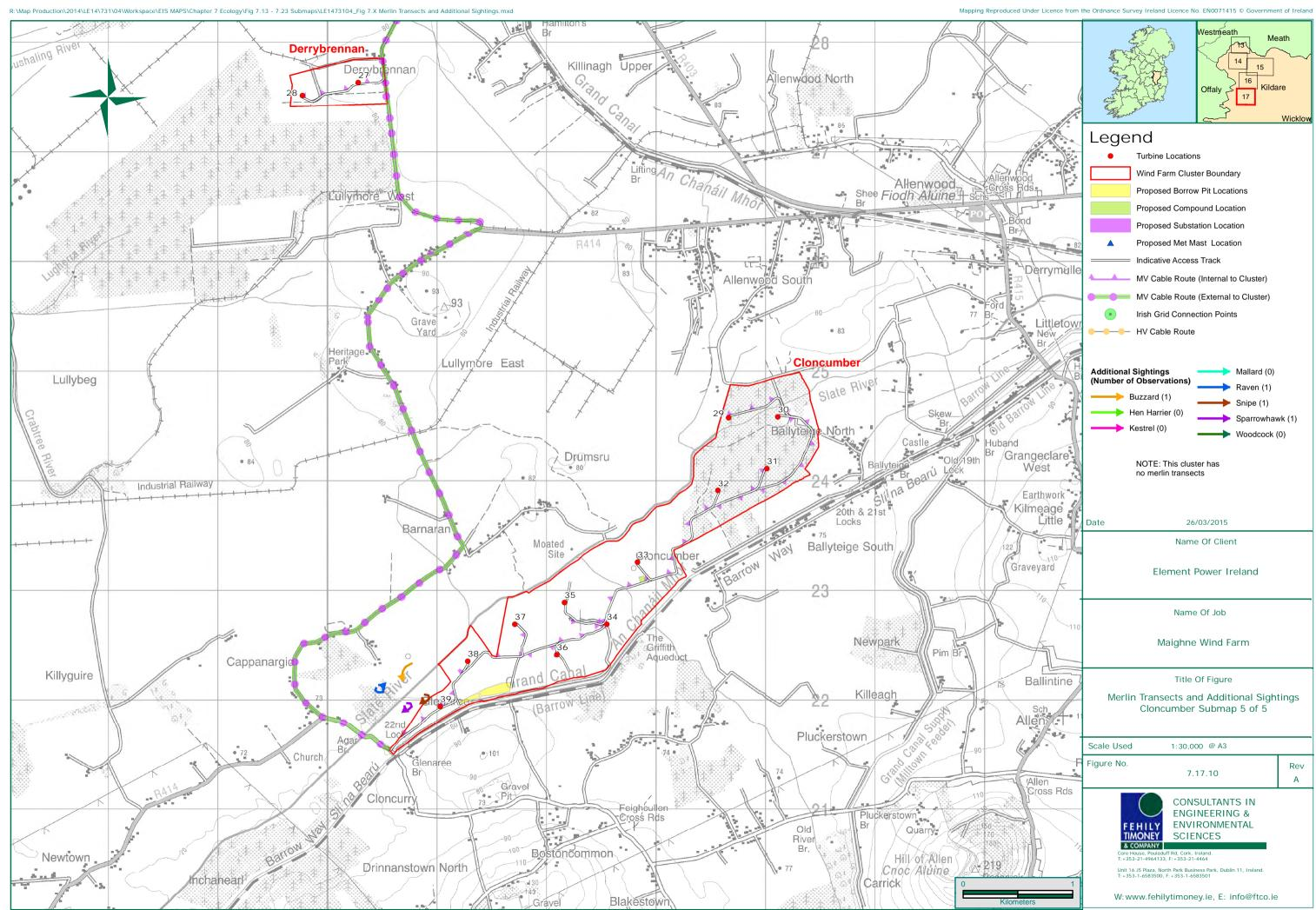


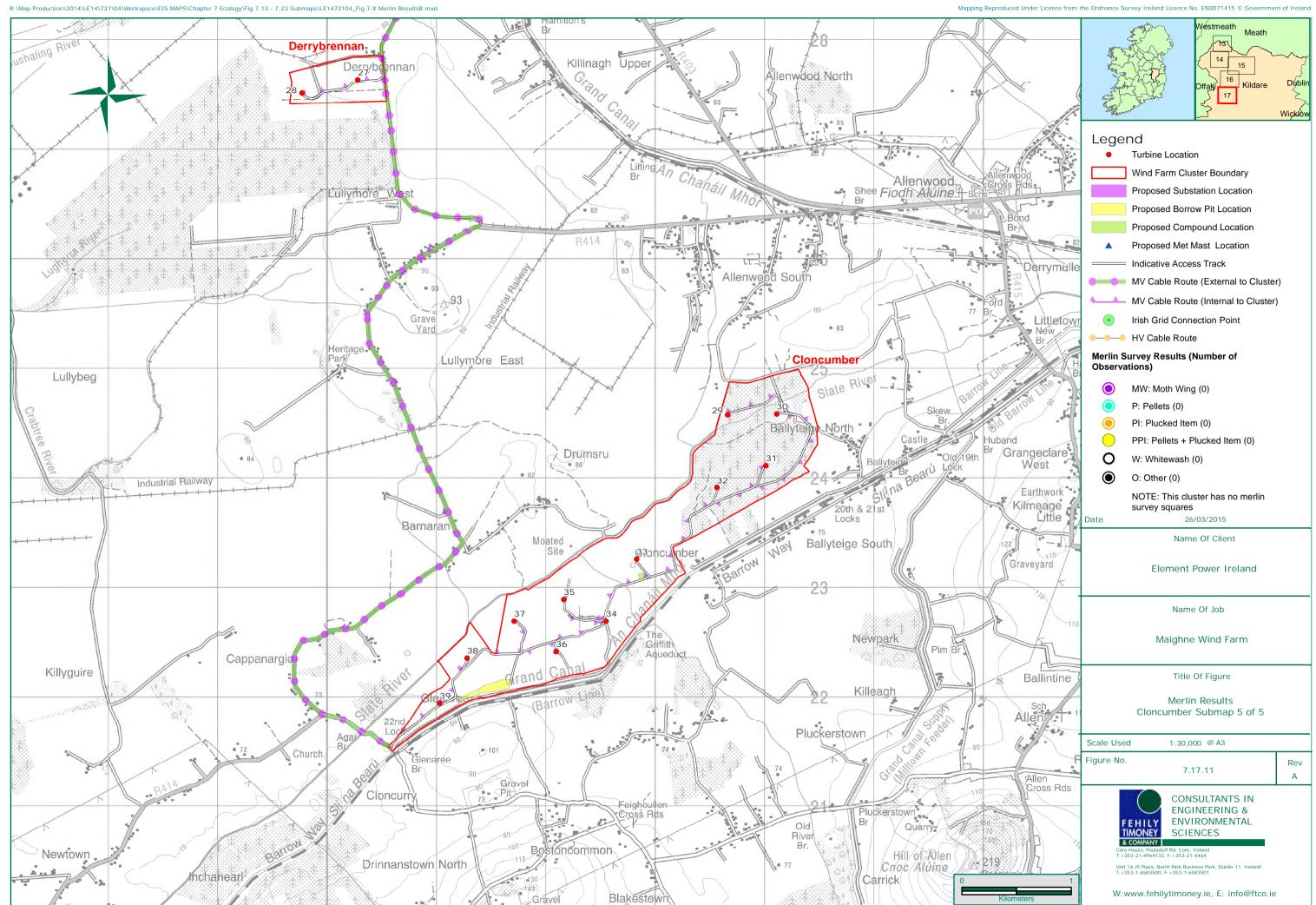


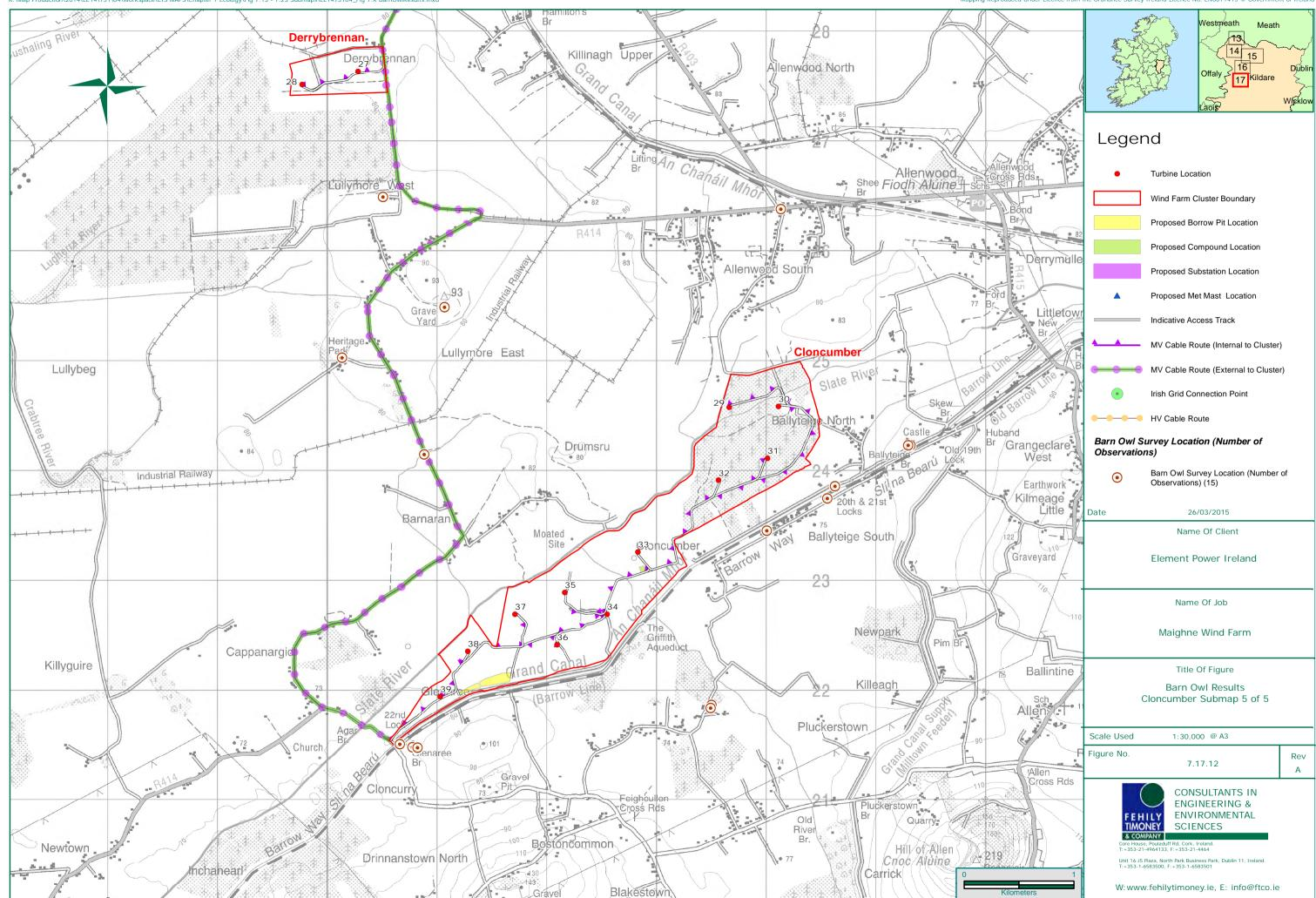


R:\Map Production\2014\LE14\731\04\Workspace\EIS MAPS\Chapter 7 Ecology\Fig 7.13 - 7.23 Submaps\LE1473104\_Fig 7.X Breeding Wader Results.mxd

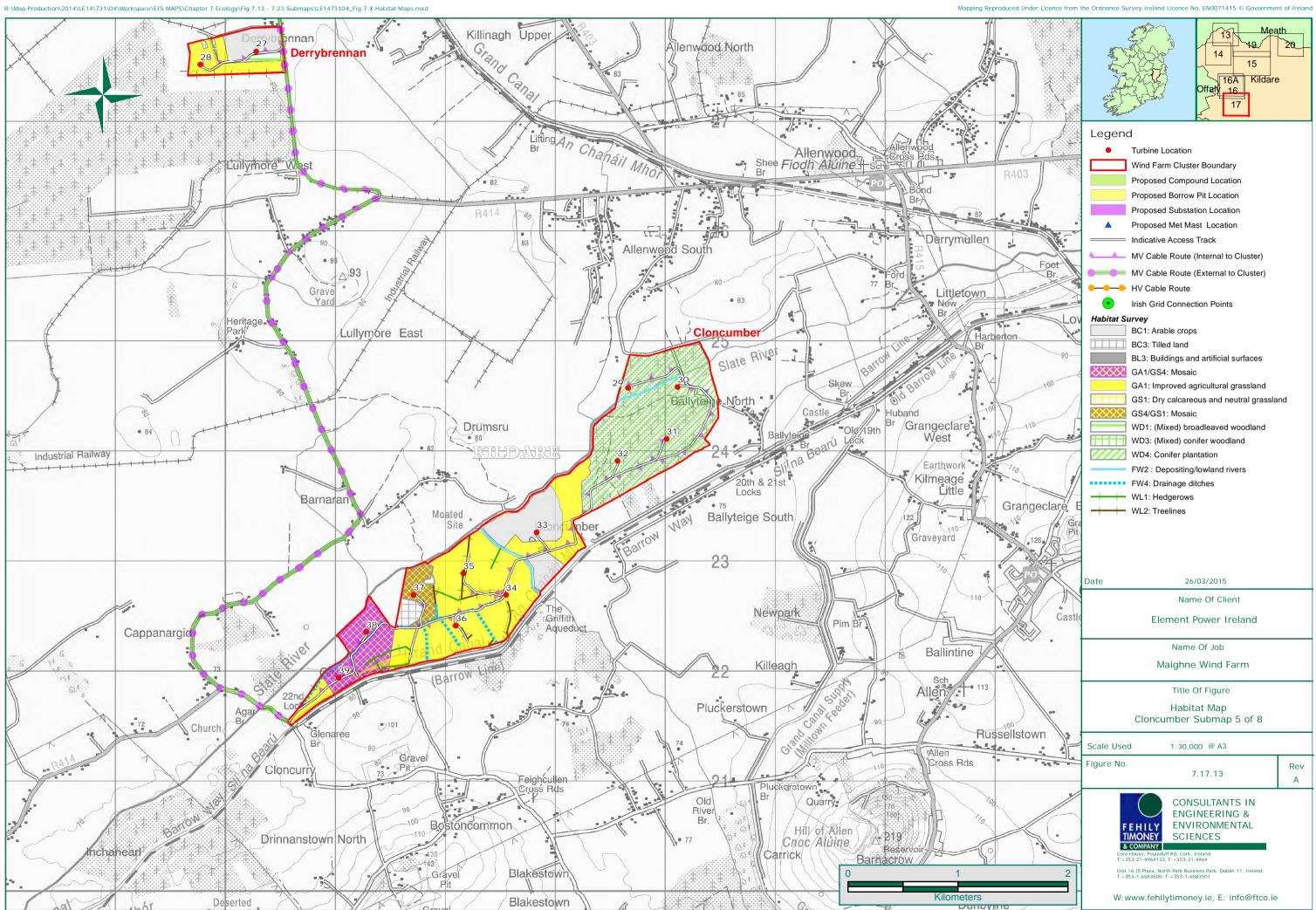


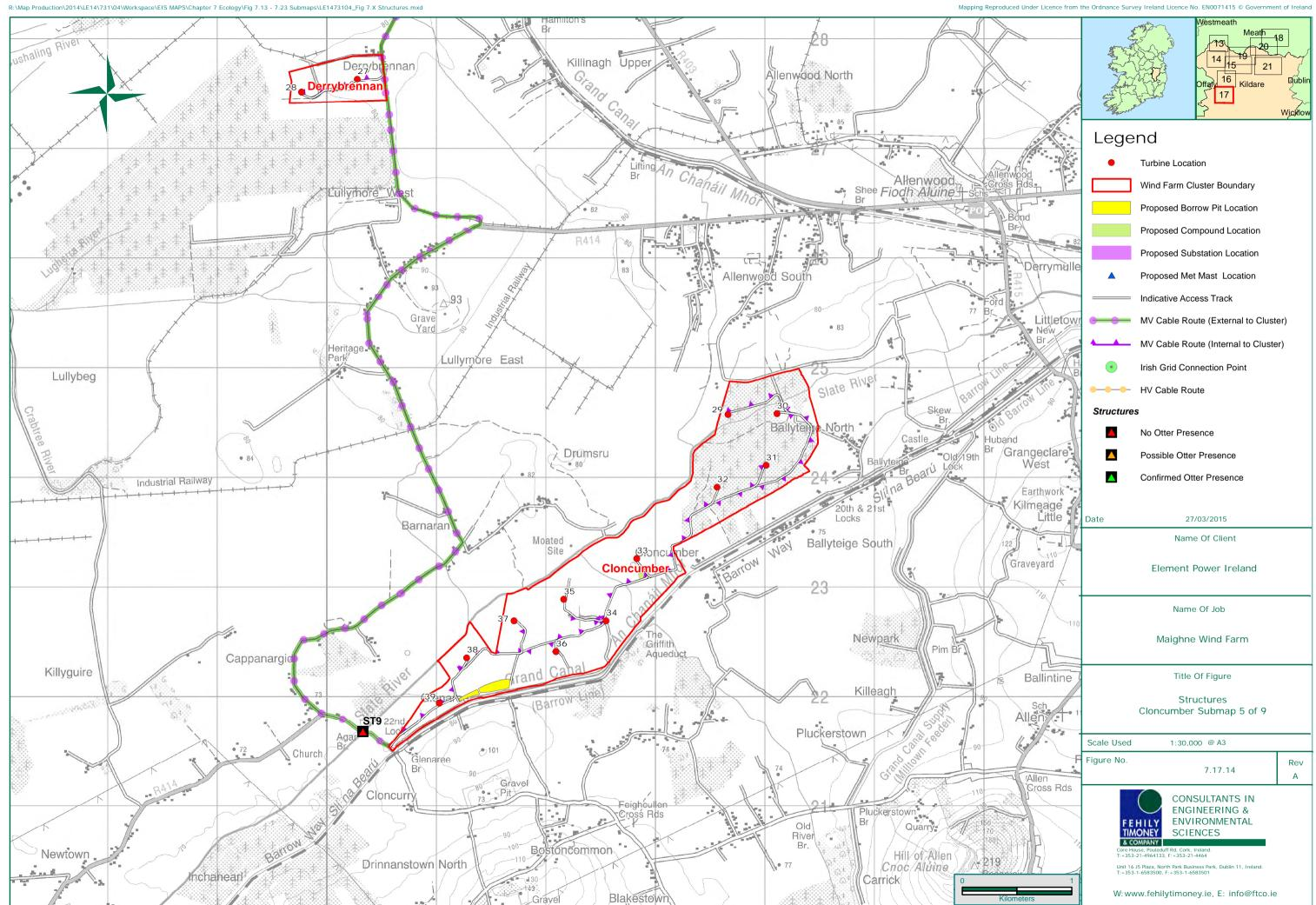


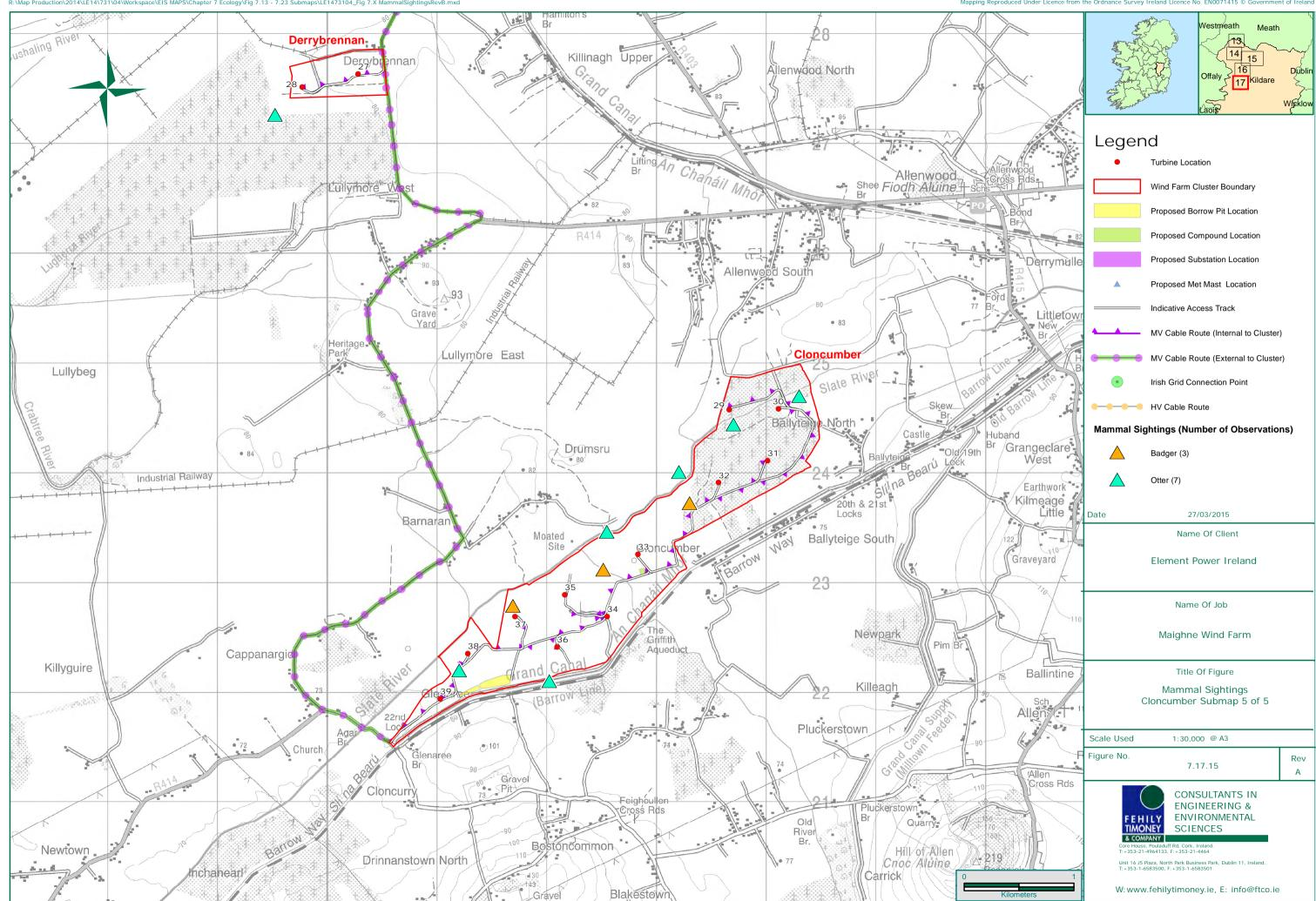




Mapping Reproduced Under Licence from the Ordnance Survey Ireland Licence No. EN0071415 © Govern

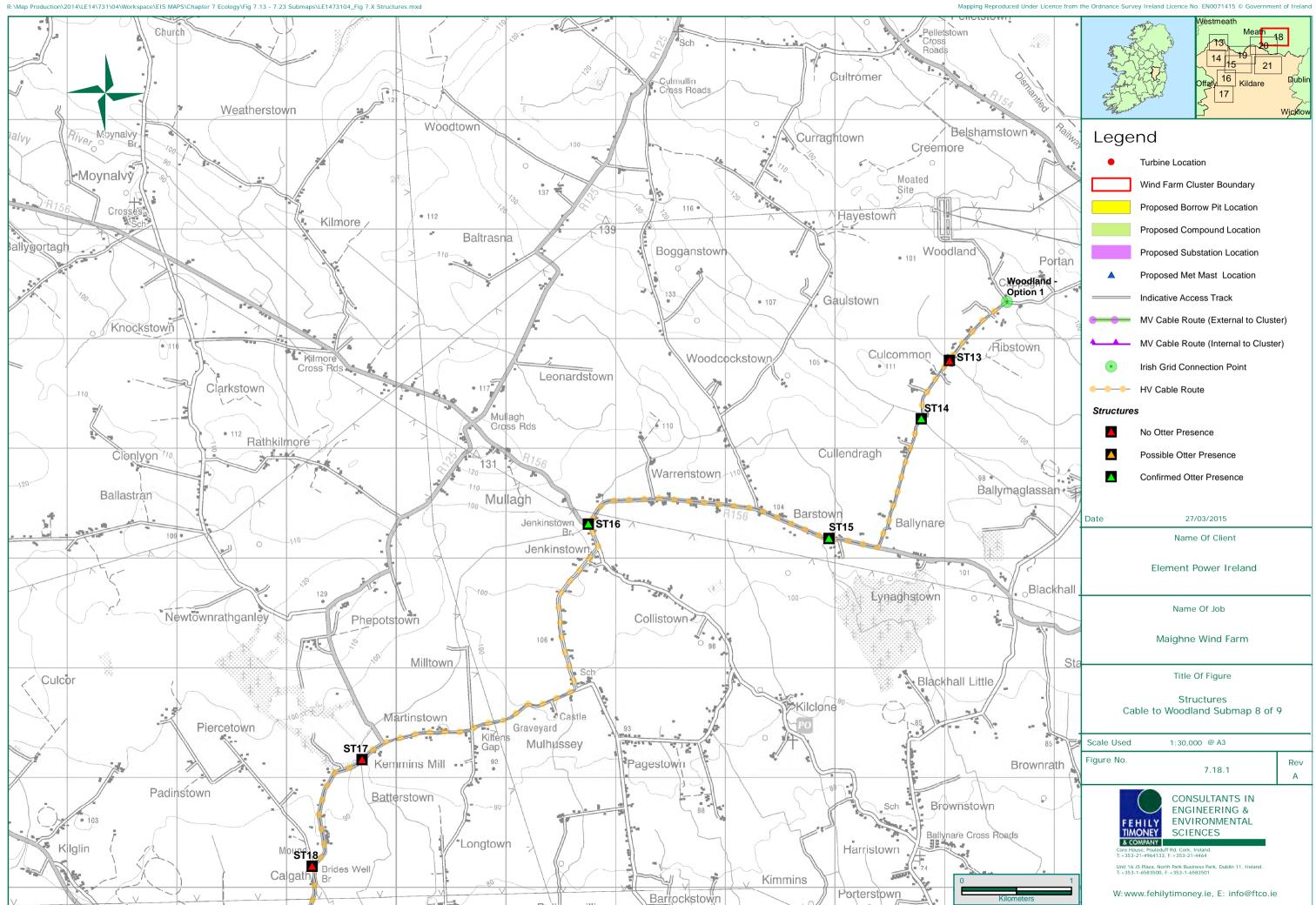


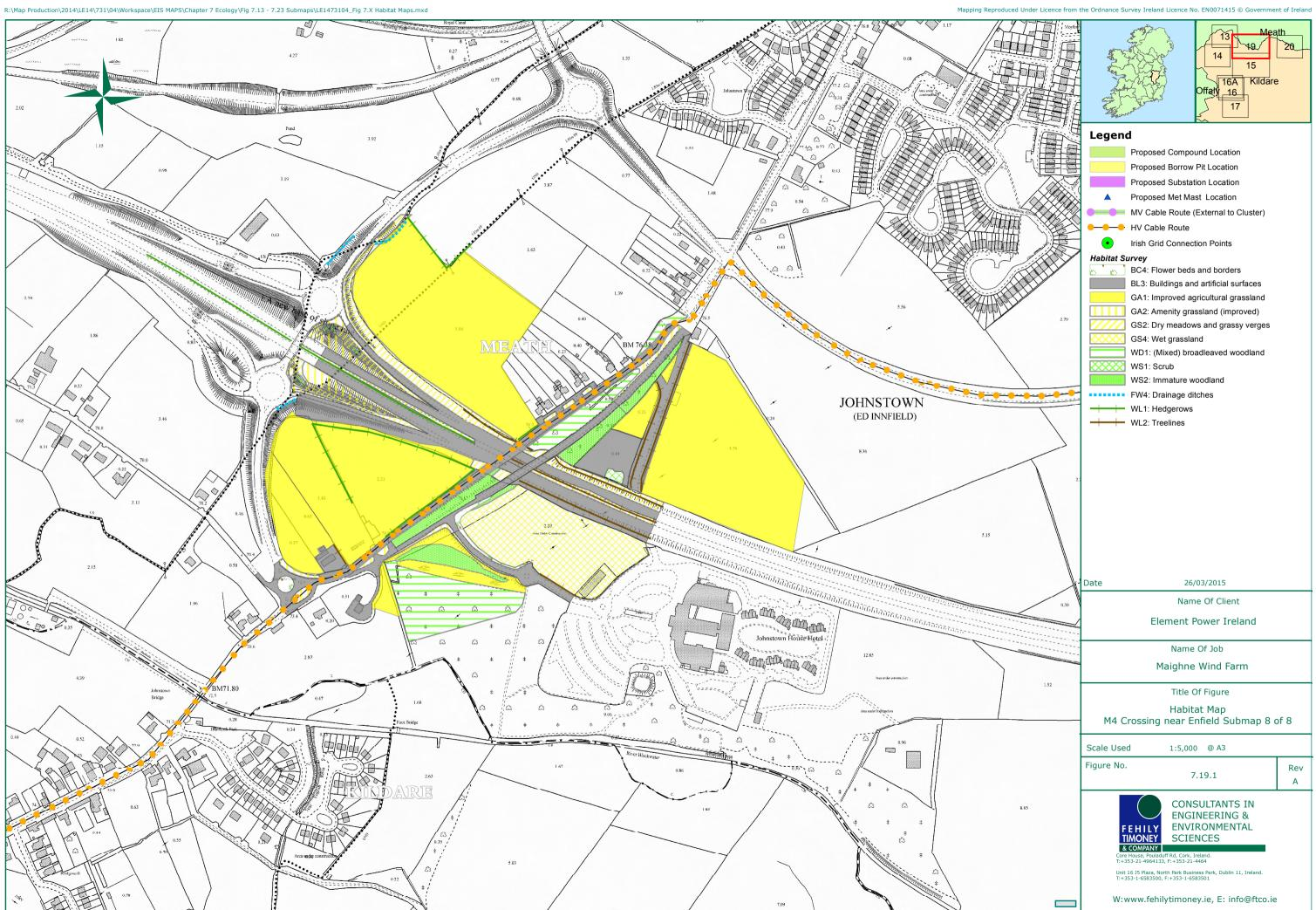


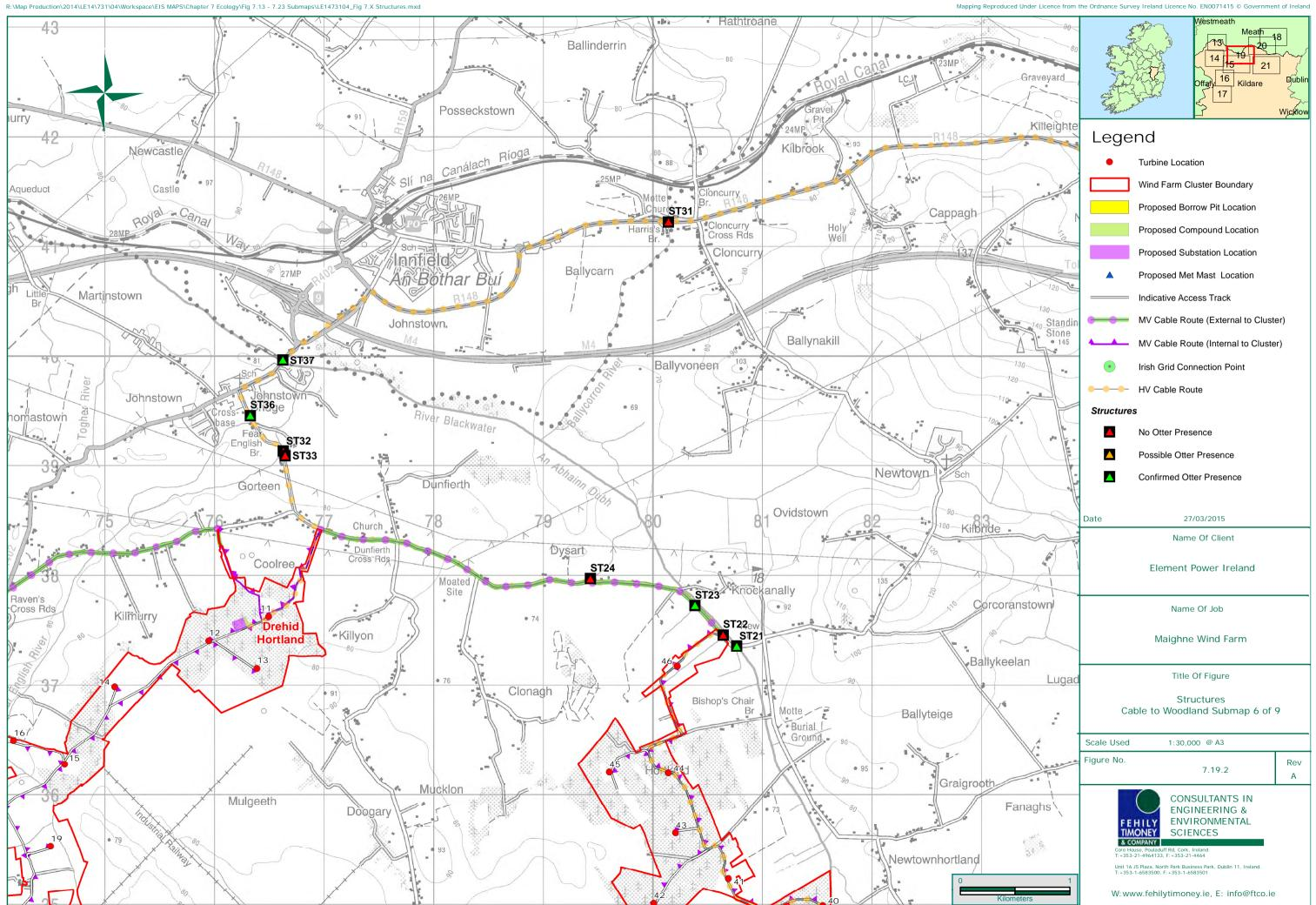


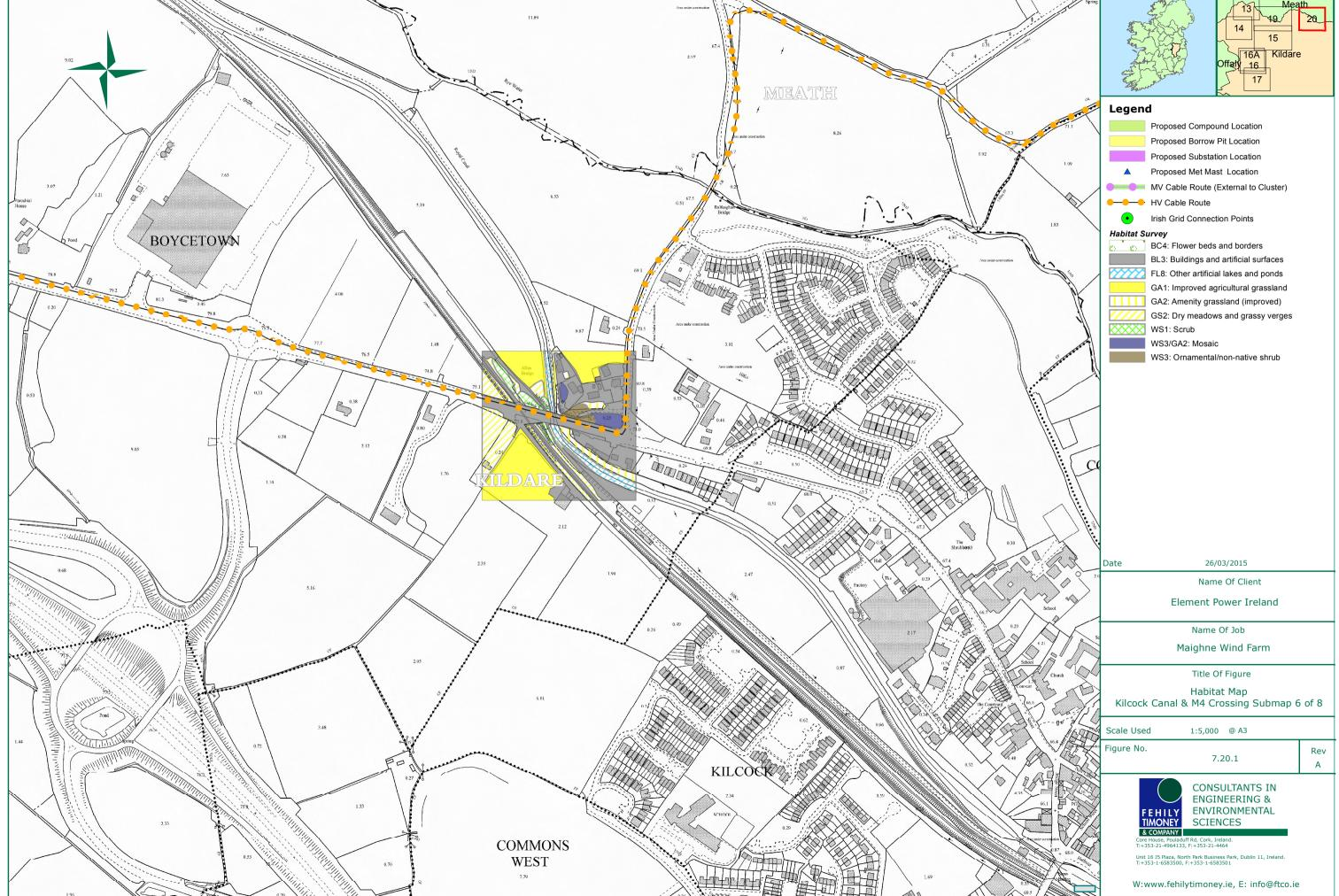
R:\Map Production\2014\LE14\731\04\Workspace\EIS MAPS\Chapter 7 Ecology\Fig 7.13 - 7.23 Submaps\LE1473104\_Fig 7.X MammalSightingsRevB.mxd

Mapping Reproduced Under Licence from the Ordnance Survey Ireland Licence No. EN0071415 © Govern









Mapping Reproduced Under Licence from the Ordnance Survey Ireland Licence No. EN0071415 © Gover nent of Ireland



